

Clare Castle. documented example upstream at escape of a Mile crocodile from the occurred it may perhaps relate to the Middle Ages, and if this event really in aristocratic circles during the late exotic beasts were highly fashionable Richard de Waldgrave. Menageries of into a mere by the armed men of Sir killed some sheep before being chased year 1405. The dragon is said to have Chronicle of John de Trokelowe for the dragon in Bures as recorded in the commemorate the appearance of a been cut into a nearby hillside to Day 855. The outline of a dragon has crowning of 5t Edmund on Christmas laying claim to be the site of the It is one of several sites in Suffolk among the best of their kind in Britain. for safe keeping. These monuments are brought here from Earls Colne Priory effigies of the Earls of Oxford were 1930s when the stone and alabaster as Chapel Barn. It was restored in the into a barn, and is still known locally park. It was subsequently converted leave the structure isolated in a deer demolished during the 14th century to courtyard of a manor house that was it was built as a private chapel in the worth a visit. Dating from circa 1220 oldest building in the parish and is well hill to the east of the village is the ST STEPHEN'S CHAPEL on the


predecessor to the north. with a rare fragment of a 16th century of the 18th and early-19th centuries an attractive weatherboarded building to the south of the village centre, is built in the 17th century. Bures Mill, of the present Victorian iron bridge was but was filled in when the predecessor medieval Common on the Essex bank The smaller channel bisected the channels to form a natural crossing. land in Essex. The river split into two with approximately a third of its 1086 the parish straddled the border by the time of the Domesday Survey in south and the Angles to the north, but



Kingdoms of the East Saxons to the century, the boundary between the the Danish conquest in the ninth THE RIVER STOUR was, until


separate Civil Parish of Bures Hamlet. the Essex bank of the Stour forms the as Bures St Mary, but the section on

The ecclesiastical parish is still known its Norman church in the 13th century.



Bures), but adopted the dedication of from Little Bures in Essex (now Mount called Great Bures to distinguish it churchyard. The parish was previously century, St Mary's was a chapel in the known as All Saints and, until the 16th In the 11th century the church was Waldegrave family of Smallbridge Hall. with a series of monuments to the medieval knight survives inside, along in 1733 but a rare wooden effigy of a of the nave was destroyed by lightning framed porches in East Anglia. The roof including one of the finest timbercontains numerous impressive features mainly from the 14th century and ST MARY'S CHURCH dates

have rivalled any in the region. of projecting oriel windows that would exposed wall timbers reveals evidence to question. Close inspection of the pet with an unfortunate habit is open whether the monkey commemorates a been a common sight at the time, but neighbours. Dancing bears would have These are probably portraits of his horseback and a butcher at his block. and depicts both a merchant on building belonged to a wealthy tanner best of its kind in the country. This early-16th century and is among the



of W.A. Church Ltd. dates from the photograph) at the High Street office carved jetty bressumer (see below buldings, such as Church House. The brick now disguise many timber framed Bakery. Later facades of plaster and and 16th centuries including The Old framed houses from the 14th, 15th woollen cloth. It retains many timberspecialising in the manufacture of

town in the Middle Ages, BURES was a wealthy industrial



BURES Highlights

Walking in BURES

# THE STOUR VALLEY

Picturesque villages, rolling farmland, rivers, meadows, ancient woodlands and a wide variety of local wildlife combine to create what many describe as the traditional English lowland landscape on the Suffolk-Essex border. The charm of the villages, fascinating local attractions and beauty of the surrounding countryside mean there's no shortage of places to go and things to see.

## VISITING BURES & THE STOUR VALLEY

- Ordnance Survey Explorer Map No 196: Sudbury, Hadleigh and the Dedham Vale.
- By Car Bures is on the B1508 between Colchester and Sudbury.
- There is FREE car parking at the Recreation Ground in Nayland Road.
- By Bus Bures is on the route between Colchester and Sudbury. Details at www.traveline.info
- By Train main line London Liverpool Street/Norwich, change at to Marks Tey. Bures is on the Marks Tey/Sudbury

Dedham Vale AONB and Stour Valley Project Tel: 01394 445225

Email: dedhamvale.project@suffolk.gov.uk Web: www.dedhamvalestourvalley.org

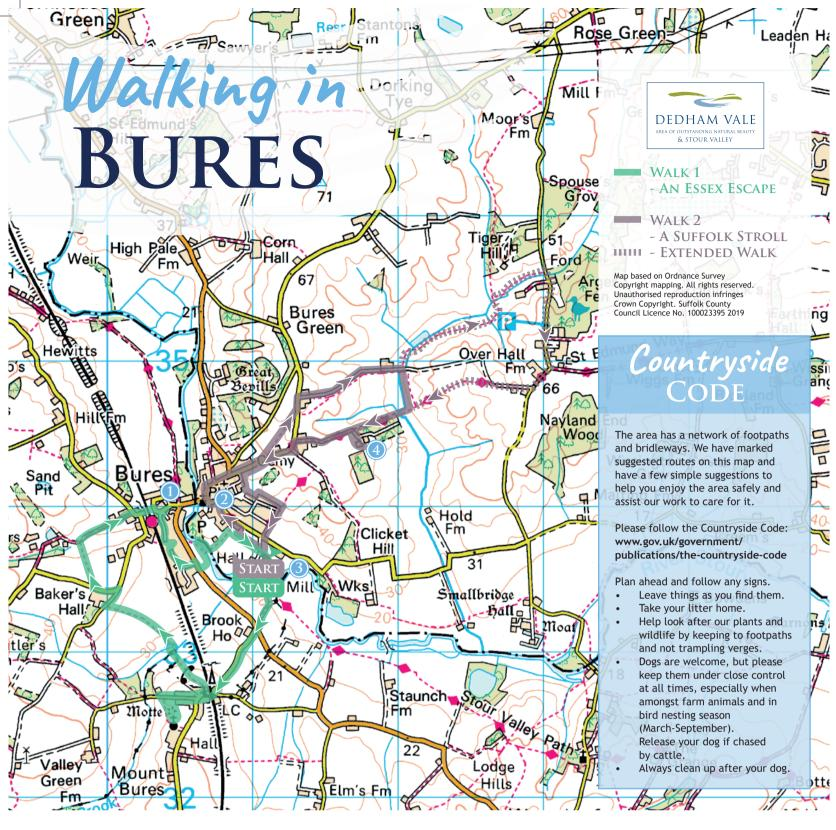








line. Details at www.greateranglia.co.uk Bures nestles in the valley at the crossing point of the Stour, where DEDHAM VALE footpaths rise out of the village giving & STOUR VALLEY the opportunity to enjoy beautiful views Printed on Recycled, FSC, ECF, Carbon Balanced Paper





## WALK AN ESSEX **ESCAPE**

**Bures Hamlet and Mount Bures** 

Walking Distance: 2.9 miles Time: 1 hour 45 minutes (not including stops) Start/ Finish:

**Bures Community Centre Carpark** Terrain: Paths and tracks, some B roads. Gentle inclines.

Turn right. Pass the Old Police House. Take the footpath on the right around the school field. From the kissing gate go straight to the gate across the field. With Nether Hall on your right, go along Walnut Tree Walk to Bures Mill, to the right of the mill, over a footbridge crossing the River Stour and through a kissing gate.

Diagonally cross the field to a kissing gate and onto a cart track. Follow the track to the B1508. Cross to Hall Road





and walk a short distance towards Mount Bures passing Brook House on the right. Opposite Brook House Barn take the footpath behind some trees, dedicated to Pauline Phillips, which

leads up to the level crossing on the Marks Tey/Sudbury railway line. Go over the railway and cross to the village sign. Turn right along Craigs Lane to the last house on the right. Just beyond the speed restriction sign take the footpath on the left. Go through a kissing gate, up the bank, across the meadow to Mount Bures

Church and the Mount.

Retrace your steps to the village sign. Take the valley footpath on the left, bear right at the bottom, left over the Cambridge Brook. Follow this path through the gate, up the field margin with the hedge and ditch on your right to Masters Farm on Balls Road. Turn right onto Balls Road, Pass Bakers Hall Farm on your left.

At Colne Road, turn left and walk past the farm on your left. Take the footpath on the right, along the field margin with the hedge on your right and down to a small stream. Cross over the footbridge.

Turn right and follow Ferriers Lane to its junction with Lamarsh Hill. Walk under the railway bridge, right into the Paddocks and walk to the very end of the cul-de-sac. Bear left, follow an alleyway down to the Colchester Road. Turn right then over the road to the footpath to the Millennium Bridge and recreation field. Walk across the field back to the car park.

## Maps

This walk can be followed in conjunction with OS Explorer series map 196: Sudbury, Hadleigh and Dedham Vale (1:25,000)

# A SUFFOLK

DEDICATED TO THE MEMORY OF **DENNIS AMBROSE 1945 – 2019** 

**Bures St Mary** 

Walking Distance: 2.4 miles or 4.3 miles if adding the extended walk. Time: 1 hour 20 minutes, or 2 hours 20 minutes if adding the extended walk. (Not including stops). Start/Finish:

Bures Community Centre Carpark Terrain: Paths and tracks, some minor roads. Gentle inclines.

Turn left out of the carpark. Walk along Nayland Road to Church Square and turn right towards Sudbury. Pass The Old Bakery on your left and Church's Office on your right. Take a right up Cuckoo Hill past the cemetery entrance, and when the pavement finishes there is a footpath to the left up a bank cut in with a few steps. Turn right at the top of the steps. Continue on this path a short distance and take a cross-field direction to the top of the hill. The path cuts through a wooded area before opening onto the Assington Road.

Turn left along the road, past Fysh House. Take the first right turning after Fysh House down a track. Follow track down to Moat Farm. Just beyond Moat Farm, at the footpath junction, turn right. Walk along field margin with trees and a ditch on your right. You will reach a stile with a dog shutter on the **right.** At this point, you have the option to extend your walk to visit Arger Fen and Tiger Hill.

### ...... **EXTENDED WALK**

TO VISIT ARGER FEN AND TIGER HILL Follow the path opposite the stile, which leads up over the brow of the hill. At the top, turn left, then right shortly afterwards, following the waymarked path down to Over Hall Cottages. When you reach the road, turn left. Continue along the road, passing High Fen Seed Store on your **left,** until you reach the parking bay and entrance for Arger Fen. Once you have visited Arger Fen, continue along the road, crossing over a small brook via a wooden footbridge at the side of the road. Almost immediately after the brook, turn left through the large gate and follow the footpath along the edge of the field, passing through another large gate, and continuing along the edge of the

During this section, **Tiger Hill** can be seen to your right. You can visit by heading up through the field, and simply retracing your steps back to the footpath to continue onwards. **Follow** the path to the gated wooden bridge on your left. Cross over and follow the footpath off to the right, with the brook on your right. Follow this path along the field margins, occasionally crossing over the brook as waymarked, all the way back to the track from Moat Farm. Cross this track to retrace your steps back along the field margin to the stile with the dog shutter on your right. 

Cross over the stile, and walk, across the flood meadow to the next stile over Assington Brook.



Climb up the cart track, turn left to St Stephen's Chapel. Behind the thatched chapel, you will find St Edmunds Stone and see the Dragon.



Return to the track, turn left and continue up the track to Fysh House Farm. At the road walk about 25m down Cuckoo Hill. Turn left onto track. Cross over the track and take the grassy path down the hill with the field on your left.

Reaching Friends Field bear left and continue around the edge of the field - with the field on your left - until you meet St Edmunds Way.

Turn right, go through the gate on the left to visit the Community Woodland before continuing down the edge of the field, crossing Nayland Road. Take the path around the school playing field, bearing right at the corner. Head for the kissing gate, follow the fenced corridor with a right turn to the Nayland Road by the Old Police House on the left. Turn left along Nayland Road to the car park.

This walk can be followed in conjunction with OS Explorer series map 196: Sudbury, Hadleigh and Dedham Vale (1:25, 000 scale)

Two of the paths used within this route are not Public Footpaths but Permissive Footpaths that the Bevills Estate are pleased to allow walkers to enjoy. The Bevills Estate is in a Higher Level Stewardship (HLS) Scheme with conservation areas for wildlife, so would be grateful if walkers stick to the paths & keep dogs on leads.